

### AMENDED AGENDA

### OCONEE COUNTY COUNCIL MEETING February 6, 2018 6:00 PM

Council Chambers, Oconee County Administrative Offices 415 South Pine Street, Walhalla, SC

Call to Order

**Public Comment Session** 

[Limited to a total of forty (40) minutes, four (4) minutes per person.]

**Council Member Comments** 

**Moment of Silence** 

**Invocation by County Council Chaplain** 

Pledge of Allegiance to the Flag of the United States of America

**Approval of Minutes** 

• January 29, 2018 Special Meeting

### **Presentation to Council**

Oconee County Fiscal Year 2017 Independent Audit by David Irwin, CPA with Mauldin & Jenkins

### Administrator Report & Agenda Summary

### **Public Hearings for the Following Ordinances**

Ordinance 2017-32 "AN ORDINANCE AUTHORIZING THE EXECUTION AND DELIVERY OF A RESIDENTIAL LEASE AGREEMENT BETWEEN OCONEE COUNTY AS LESSOR AND KENT CROOKS AS LESSEE FOR CERTAIN REAL PROPERTY, INCLUDING ALL IMPROVEMENTS THEREON, LOCATED AT 207 CROOKS ROAD, SENECA, SOUTH CAROLINA; AND OTHER MATTERS RELATED THERETO."

Ordinance 2017-33 "AN ORDINANCE AMENDING CHAPTER 38 OF THE OCONEE COUNTY CODE OF ORDINANCES, IN CERTAIN LIMITED REGARDS AND PARTICULARS ONLY, REGARDING THE LAKE OVERLAY DISTRICT WITH PARTICULAR REFERENCE BEING MADE TO THE NATURAL VEGETATIVE BUFFER; AND OTHER MATTERS RELATED THERETO."

### Third Reading of the Following Ordinances

Ordinance 2017-32 Ordinance 2017-33

[see caption above]

[see above caption]

### **Second Reading of the Following Ordinances**

Ordinance 2018-04 "AN ORDINANCE AMENDING CHAPTER 38 OF THE OCONEE COUNTY CODE OF ORDINANCES, IN CERTAIN LIMITED REGARDS AND PARTICULARS ONLY, REGARDING SETBACK LANGUAGE FOR COMMERCIAL

Council's meetings shall be conducted pursuant to the South Carolina Freedom of Information Act, Council's Rules and the Model Rules of Parliamentary Procedure for South Carolina Counties, latest edition. This agenda may not be inclusive of all issues which Council may bring up for discussion at this meeting. Items are listed on Council's agenda to give public notice of the subjects and issues to be discussed, acted upon, received as information and/or disposed of during the meeting. Items listed on Council's agenda may be taken up, tabled, postponed, reconsidered, removed or otherwise disposed of as provided for under Council's Rules, and Model Rules of Parliamentary Procedure for South Carolina Counties, latest edition, if not specified under Council's rules.

#### STRUCTURES; AND OTHER MATTERS RELATED THERETO."

[Commercial Structure Setback Language]

### First Reading of the Following Ordinances

Ordinance 2018-07 "AN ORDINANCE AUTHORIZING THE EXECUTION AND DELIVERY OF A RESIDENTIAL LEASE AGREEMENT BETWEEN OCONEE COUNTY AS LESSOR AND JULIE IBRAHAM AS LESSEE FOR CERTAIN REAL PROPERTY, INCLUDING ALL IMPROVEMENTS THEREON, LOCATED IN HANGAR E, OCONEE COUNTY AIRPORT PROPERTY, SENECA, SOUTH CAROLINA; AND OTHER MATTERS RELATED THERETO."

### First & Final Reading for the Following Resolutions

**RESOLUTION R2018-03** "A RESOLUTION EXPRESSING INTENT TO CEASE COUNTY MAINTENANCE ON, AND TO AUTHORIZE COUNTY CONSENT TO JUDICIAL ABANDONMENT OF, EMMANUEL CHURCH DRIVE, AN OCONEE COUNTY PUBLIC ROAD; AND OTHER MATTERS RELATED THERETO."

### **Discussion Regarding Action Items**

| <b>Board &amp; Commission Appointments</b> (IF ANY)   | [Seats listed are all co-terminus seats] |
|---|--|
| Building Codes Appeal Board   |  |
| Conservation Bank Board   | District II                              |
| Board of Zoning Appeals   | District V                               |
| Unfinished Business [to include Vote and/or Action on matters brown New Business [may include items which may be scheduled for final action | [None scheduled.]                        |
| Council Committee Reports Recreation Review Task Force / Mr. Davis  | [None scheduled.][01/16/2018]            |

### **Executive Session**

[upon reconvening Council may take a Vote and/or take Action on matters brought up for discussion in Executive Session, if required] For the following purposes, as allowed for in § 30-4-70(a) of the South Carolina Code of Laws:

### **Adjourn**

Assisted Listening Devices [ALD] are available to accommodate the special needs of citizens attending meetings held in Council Chambers.

ALD requests should be made to the Clerk to Council at least 30 minutes prior to the meeting start time.

County Council, Committee, Board & Commission meeting schedules, agendas are posted at the Oconee County Administration Building & are available on the County Council Website.

### STATE OF SOUTH CAROLINA COUNTY OF OCONEE

### **ORDINANCE 2017-32**

AN ORDINANCE AUTHORIZING THE EXECUTION AND DELIVERY OF A RESIDENTIAL LEASE AGREEMENT BETWEEN OCONEE COUNTY AS LESSOR AND KENT CROOKS AS LESSEE FOR CERTAIN REAL PROPERTY, INCLUDING ALL IMPROVEMENTS THEREON, LOCATED AT 207 CROOKS ROAD, SENECA, SOUTH CAROLINA; AND OTHER MATTERS RELATED THERETO.

WHEREAS, Oconee County, South Carolina (the "County") is a body politic and corporate and a political subdivision of the State of South Carolina and is authorized by the provisions of Title 4, Chapter 9 of the Code of Laws of South Carolina 1976, as amended, to lease real property and to make and execute contracts; and

WHEREAS, Mr. Kent Crooks entered into a residential lease agreement with Oconee County, South Carolina, for certain improved real property located at 207 Crooks Road, Seneca, South Carolina, TMS #268-00-03-039 (the "Premises"), beginning January 1, 2017 and ending on December 31, 2017; and

WHEREAS, it is the desire of the County to enter into a new and separate lease with Mr. Crooks, such lease being captioned Lease Agreement (the "Lease"), attached hereto as Exhibit "A," for a term of one (1) year beginning January 1, 2018 and ending on December 31, 2018; and

WHEREAS, the Oconee County Council (the "Council") has reviewed the form of the Lease, attached hereto as Exhibit "A," and determined that it is in the best interest of the County and its residents and citizens for the County to execute and enter into the Lease, and the Council wishes to approve the same and to authorize the County Administrator to execute and deliver the Lease and all related agreements and documents necessary or incidental thereto.

NOW THEREFORE, be it ordained by Council in meeting duly assembled that:

Section 1. Lease Approved. The Lease is hereby approved, and the County Administrator is hereby authorized to execute and deliver the Lease in substantially the same form as Exhibit "A."

Section 2. Related Documents and Instruments; Future Acts. The County Administrator is hereby authorized to negotiate such documents and instruments which

may be necessary or incidental to the Lease and to execute and deliver any such documents and instruments on behalf of the County.

Section 3. Severability. Should any term, provision, or content of this Ordinance be deemed unconstitutional or otherwise unenforceable by any court of competent jurisdiction, such determination shall have no effect on the remainder of this Ordinance.

General Repeal. All ordinances, orders, resolutions, and actions of Section 4. the Oconee County Council inconsistent herewith are, to the extent of such inconsistency only, hereby repealed, revoked, and superseded.

Section 5. Effective Date. This Ordinance shall become effective and be in full force and effect from and after public hearing and third reading in accordance with the Code of Ordinances of Oconee County, South Carolina.

| ORDAINED in meeting, duly asse | embled, this of          | , 2018.     |
|--------------------------------|--------------------------|-------------|
| ATTEST:                        |                          |             |
| Katie Smith                    | Edda Cammick             | <del></del> |
| Clerk to Oconee County Council | Chair Oconee County Cour | ncil        |

First Reading: December 19, 2017 Second Reading:

January 16, 2018

Third Reading: Public Hearing: February 6, 2018

February 6, 2018

#### EXHIBIT A

#### STATE OF SOUTH CAROLINA

COUNTY OF OCONEE

### LEASE AGREEMENT

THIS LEASE AGREEMENT (the "Lease"), made this \_\_\_\_\_ day of \_\_\_\_\_, 2018, ("Effective Date") by and between Oconee County, South Carolina, a body politic and corporate and a political subdivision of the State of South Carolina ("Lessor") and Kent Crooks ("Lessee").

WHEREAS, Lessor owns and holds fee simple title to that certain piece, parcel, or lot of land and all improvements thereon, located in the State of South Carolina, County of Oconee, containing 20.83 acres, more or less, and being generally located at 207 Crooks Road, Seneca, South Carolina, and having Oconee County TMS# 268-00-03-039 (the "Premises");

WHEREAS, Lessor wishes to lease unto Lessee, and Lessee wishes to lease from Lessor the Premises; and

WHEREAS, Lessor and Lessee have each represented and warranted, and hereby do represent and warrant, that they have the power and authority to execute and enter into this Lease, and upon such execution and delivery that this Lease shall be enforceable against each in accordance with its terms, all requisite approvals and authorization necessary or requisite for the execution and delivery of this Lease having been obtained prior to the Effective Date.

NOW, THEREFORE, in consideration of the above recitals (which are incorporated herein as covenants, representations, or warranties, as applicable, made in this Lease), the mutual covenants set forth herein, and other good and valuable consideration, the receipt and sufficiency of which is hereby acknowledged, the parties hereto agree as follows:

- 1. LEASE OF PREMISES. Lessor does hereby devise and lease to Lessee, and Lessee does hereby lease from Lessor, the Premises for a period of one (1) year commencing January 1, 2018 and ending December 31, 2018 (the "Lease Term"), unless sooner terminated as provided herein. Lessee shall use the Premises only for residential purposes. Subject to the conditions of this Lease, Lessor agrees that Lessee may peaceably have, hold, and enjoy the Premises without hindrance by Lessor.
- 2. AMOUNT AND PAYMENT FOR LEASEHOLD INTEREST. Lessee covenants to pay to "Oconee County" at 415 S. Pine Street, Walhalla, SC 29691, or such other place as Lessor shall designate in writing, as rent for said Premises, the amount of Six Thousand and 00/100 (\$6,000.00) Dollars for the one (1) year Lease Term. Such rent

payment shall be delivered to Lessee in twelve (12) equal monthly installments of Five Hundred and 00/100 (\$500.00) Dollars, and such rent payments are to be received on or before the first (1<sup>st</sup>) day of each month, with the first payment being due at the signing hereof. A security deposit is not required.

- 3. BREACH OR DEFAULT. If any term or provision of this Lease is violated by Lessee and such violation is not cured within thirty (30) days following the giving of written notice thereof by Lessor to Lessee, this Lease shall, at the option of Lessor, terminate and Lessor may thereupon lawfully enter into or upon the Premises, repossess the same, and expel Lessee therefrom without prejudice to any other claim or remedy Lessor may have for the collection of rent and/or for damages for breach of this Lease.
- LESSEE'S MAINTENANCE AND REPAIR OF THE PREMISES. 4. Except as hereinafter provided, Lessee shall maintain and keep the exterior and interior of the Premises in good repair, free of refuse and rubbish, and shall return the same at the expiration or termination of this lease in as good condition as received by Lessee, ordinary wear and tear excepted; provided, however, that if alterations, additions, and/or installations shall have been made by Lessee as provided for in this lease, Lessee shall be required to restore the Premises to the condition in which it was prior to such alterations. additions, and/or installations. Lessee shall be responsible for care, repair, and maintenance of all interior items, including mechanical, plumbing, electrical, carpeting, walls, and HVAC. Lessee shall maintain the areas around the front and rear doors, sidewalks, and delivery areas in a clean, neat, and orderly condition. Lessee will not commit any waste of or on the Premises and will pay for all damages to buildings or equipment caused by Lessee. Lessee shall not use or permit the use of the Premises in violation of any present or future local, state, or federal regulation or law. Lessee shall be responsible for all maintenance costs associated with the Premises.
- 5. LESSEE'S ALTERATIONS, ADDITIONS, INSTALLATIONS, AND REMOVAL THEREOF. Lessee may not, either at the commencement of or during the Lease Term, make any alterations in and/or additions to the Premises including, without limitation of the generality of the foregoing, alterations to the mechanical, electric, and plumbing systems without the written consent of Lessor.
- 6. UTILITIES, TAXES, AND INSURANCE. Lessee shall pay all charges for water, gas, sewer, electricity, and any other utility or operational cost associated with the Premises. Lessee shall be responsible for the payment of any taxes imposed on personal property situated at the Premises. Lessee shall maintain a general policy of liability insurance issued by a carrier, and in an amount, satisfactory to Lessor, by the terms of which Lessor and Lessee are named as insureds and are indemnified against liability for damage or injury to property or persons (including death) entering upon or using the Premises. Lessor will not be responsible for any loss to personal property of Lessee, or Lessee's guests, invitees, licensees, or others entering the Premises. It is, therefore, Lessee's responsibility to obtain insurance to cover such property and/or loss.

- 7. RELEASE, HOLD HARMLESS, ASSUMPTION OF RISK, AND INDEMNITY. Lessee, its employees, agents, and representatives, knowingly and freely assume all risks associated with its possession, use, and occupation of the Premises, both known and unknown; Lessee assumes full responsibility for its activities in relation hereto, and shall indemnify and hold harmless Lessor, its Council members, employees, officers, and representatives, from any and all claims for any damage, injury, accident, illness, loss, or other such claim incurred at or about the Premises, as brought forth or alleged by any person, including Lessee, its employees, agents, and representatives as relates to the activities of Lessee.
- 8. OBSERVANCE OF LAWS. Lessee shall duly obey and comply with all public laws, ordinances, rules, or regulations related to the use of the Premises.
- 9. DAMAGE BY FIRE, ETC. In the event the Premises are damaged by fire, flood, storm, civil commotion, or other unavoidable cause, to an extent not repairable within one hundred twenty (120) days of the date of such damage, this Lease shall terminate as of the date of such damage.
- 10. ASSIGNMENT. Lessee may not assign this lease or sub-let the Premises or any part thereof for any use, without the written consent of Lessor.
- 11. LESSOR'S RIGHT TO ENTER PREMISES. Lessee shall permit Lessor and Lessor's agents to enter at all reasonable times to view the state and condition of the Premises or to make such alterations or repairs therein as may be necessary for the safety and preservation thereof, or for any other reasonable purpose. Apart from entrance made necessary by emergency or exigent circumstance, Lessor shall give Lessee twenty-four (24) hours' advance notice of its desire to exercise its right to enter the Premises.
- 12. ENTIRE AGREEMENT. This Lease constitutes all of the covenants, promises, agreements, conditions, and understandings between Lessor and Lessee concerning the Premises, and there are no covenants, promises, agreements, conditions, or understandings, either oral or written, between them other than as herein set forth.
- 13. SECTION HEADING. The section headings, as to the contents of particular sections herein, are inserted only for convenience and are in no way to be construed as part of such section or as a limitation on the scope of the particular section to which they refer.
- 14. GOVERNING LAW. This Lease shall be governed by, construed, and enforced in accordance with the laws of the State of South Carolina.
- 15. NOTICES. It is agreed that all notices regarding this Lease shall be sent via US Postal Mail to:

Lessor: Oconee County

Attn: T. Scott Moulder, Administrator 415 S. Pine St. Walhalla, South Carolina 29691

Contact Number: 864-638-4244

Lessee:

James Kent Crooks

93 Goose Knob

Riverton, Wyoming 82501

Contact Telephone Number: 307-709-0106

or to such other addresses as may be from time to time authorized by Lessor or Lessee respectively.

16. COUNTERPART. This Lease may be executed in one or more counterparts, each of which shall constitute an original, and all of which shall constitute one and the same document.

AND IT IS MUTUALLY UNDERSTOOD AND AGREED that the covenants and agreements herein contained shall insure to the benefit of and be equally binding upon the respective executors, administrators, heirs, successors and assigns of the parties hereto.

IN WITNESS WHEREOF, the parties hereto have executed this Lease as of the Effective Date set forth above.

| WITNESS: | LESSOR:                       |
|----------|-------------------------------|
|          | OCONEE COUNTY, SOUTH CAROLINA |
|          | By: Its: County Administrator |
|          | LESSEE:                       |
|          | By: James Kent Crooks         |
|          |                               |

### STATE OF SOUTH CAROLINA COUNTY OF OCONEE ORDINANCE 2017-33

AN ORDINANCE AMENDING CHAPTER 38 OF THE OCONEE COUNTY CODE OF ORDINANCES, IN CERTAIN LIMITED REGARDS AND PARTICULARS ONLY, REGARDING THE LAKE OVERLAY DISTRICT WITH PARTICULAR REFERENCE BEING MADE TO THE NATURAL VEGETATIVE BUFFER; AND OTHER MATTERS RELATED THERETO.

WHEREAS, consistent with the powers granted county governments by S.C. Code § 4-9-25 and S.C. Code § 4-9-30 Oconee County ("County") a body politic and corporate and a political subdivision of the State of South Carolina, acting by and through its governing body, the Oconee County Council (the "County Council"), has the authority to enact regulations, resolutions, and ordinances, not inconsistent with the Constitution and the general law of the State of South Carolina, including the exercise of such powers in relation to health and order within its boundaries and respecting any subject as appears to it necessary and proper for the security, general welfare, and convenience of the County or for preserving health, peace, order, and good government therein; and,

WHEREAS, the County has adopted multiple ordinances for the effective, efficient governance of the County, which, subsequent to adoption, are codified in the Oconee County Code of Ordinances (the "Code of Ordinances"), as amended; and,

WHEREAS, the County is authorized by Section 4-9-30(9) and Chapter 29 of Title 6 of the South Carolina Code of Laws, among other sources, to impose land use restrictions and development standards in the unincorporated areas of the County; and,

WHEREAS, County Council recognizes that there is a need to revise the law of the County to meet the changing needs of the County and that there is a need to amend, specifically, certain sections of Chapter 38 of the Code of Ordinances involving the Lake Overlay District with specific reference being made to changes intended to improve preservation of the Natural Vegetative Buffer; and,

WHEREAS, County Council has therefore determined to modify Chapter 38 of the Code of Ordinances and to affirm and preserve all other provisions of the Code of Ordinances not specifically, or by implication, amended hereby.

**NOW, THEREFORE**, it is hereby ordained by the Oconee County Council, in meeting duly assembled, that:

- 1. Section 38-11.1 of Chapter 38 of the Code of Ordinances, entitled *Lake overlay district*, is hereby revised, rewritten, and amended to read as set forth in Attachment A, which is attached hereto and incorporated herein by reference.
- 2. County Council hereby declares and establishes its legislative intent that Attachment A become the applicable zoning provisions of the County, or parts thereof, with regard to the sections amended by Attachment A, from and after its adoption, states its intent to so adopt Attachment A, and directs that a public hearing thereon be undertaken by County Council or the Oconee County Planning Commission, in accord with and as required by Section 6-29-760 and by Section 4-9-130, South Carolina Code, 1976, as amended.
- 3. Should any part or provision of this Ordinance be deemed unconstitutional or unenforceable by any court of competent jurisdiction, such determination shall not affect the rest and remainder of this Ordinance, all of which is hereby deemed separable.
- 4. All ordinances, orders, resolutions, and actions of County Council inconsistent herewith are, to the extent of such inconsistency only, hereby repealed, revoked, and rescinded. However, nothing contained herein, or in the attachment hereto, shall cancel, void, or revoke, or shall be interpreted as cancelling, voiding, or revoking, ex post facto, in any regard any prior performance standard, zoning or rezoning acts, actions, or decisions of the County or County Council based thereon, which were valid and legal at the time in effect and undertaken pursuant thereto, in any regard.
- 5. All other terms, provisions, and parts of the Code of Ordinances, and specifically, but without exception, the remainder of Section 38-11.1 of Chapter 38, not amended hereby, directly or by implication, shall remain in full force and effect.
- 6. This Ordinance shall take effect and be in full force and effect from and after third reading and enactment by County Council.

| ORDAINED in meeting, duly ass  | sembled, this, 2018.         |
|--------------------------------|------------------------------|
| ATTEST:                        |                              |
| Katie D. Smith                 | Edda Cammick                 |
| Clerk to Oconee County Council | Chair, Oconee County Council |
|                                |                              |

First Reading: December 19, 2017
Second Reading: January 16, 2018
Third Reading: February 6, 2018
Public Hearing: February 6, 2018

#### ATTACHMENT A

Sec. 38-11.1. - Lake overlay district.

- (a) Title: Lake overlay district.
- (b) Definition: The lake overlay is not intended to be a separate zoning district, but shall be assigned to the shoreline areas of Oconee County lakes that are considered by county council to be vital to the economic prosperity and general well-being of all county citizens.
- (c) Intent: This overlay is intended to protect water quality, maintain natural beauty, and limit secondary impacts of new development that may negatively affect the lifestyles of those living near the lakeshore and the general enjoyment of the lakes by all citizens.
- (d) Boundary: The boundaries of the lake overlay district are shown on the Official Oconee County Zoning Map, and are divided into the following sub-districts:
  - (1) Keowee/Jocassee Overlay (Lakes Keowee and Jocassee). The following standards shall apply within 750 feet of the full pond contour of Lake Keowee and Lake Jocassee, to be measured along a perpendicular line from the full-pond contour.
    - a. Standards.
      - No single-family or multi-family development shall have a net density greater than two dwelling units per acre within the boundary of the overlay.
      - 2. No structure constructed in the overlay shall have a building height greater than 65 feet above finished grade. In no circumstance shall the grade elevation be altered beyond that necessary to provide for structural soundness. For the purposes of this section, unless otherwise stated, all dimensions, heights, elevations and other specifications related to structures shall be measured in accordance with adopted building codes.
      - 3. Marinas and commercial boat storage shall comply with Duke Energy's regulations and shall not be located within a mile radius of an existing platted and properly recorded subdivision.
      - 4. All non-residential projects that have a proposed developed area fully or partially located within the boundaries of the Lake Keowee/Jocassee Overlay shall be subject to a special exception hearing by the board of zoning appeals. The board of zoning appeals shall use Appendix A as a guide and for good cause shown they may waive the strict application of any standard therein.
      - 5. Natural Vegetative Buffer.
        - (i) The Natural Vegetative Buffer shall be established on all waterfront parcels whose property line is located within 25 feet from the full pond contour. Those parcels not meeting these criteria shall be exempt from this standard. A map indicating those parcels to which the standards of this section apply, as well as the status of the establishment of the

- required buffer, shall be created and maintained as a layer in the county's Geographic Information System (GIS), and shall be available to the public.
- (ii) The Buffer shall extend to a depth of 25 feet measured along a perpendicular line from the full-pond contour (800 feet above MSL for Keowee and 1100 feet above MSL for Jocassee). Shoreline stabilization shall be permitted provided any soil disturbance or other stabilization activities are supervised and approved by the appropriate licensed design professional and submitted to the Zoning Administrator. Right-of-way maintenance activities by all utilities shall be exempt.
- (iii) Motorized equipment will be permitted inside the Natural Vegetative Buffer if:
  - a. required to remove dead or dying trees, as confirmed by a certified arborist, forester or Zoning Administrator
  - b. required for remediation purposes, as permitted by the Zoning Administrator.
  - c. required for construction of the 15% view lane path or permitted patio/deck.
  - d. required for work related to installing permitted electrical/water piping into the Lake.
  - e. Golf carts and similar vehicles are permitted to utilize the path of the permitted 15% View Lane(s).
- (iv) All structures and landscaping existing at the time of adoption of this chapter shall be considered as permitted and shall not be considered impediments to the buffer.
- (v) Silt Fences: In order to ensure that the Natural Vegetative Buffer is maintained during the development of property, properly installed, entrenched and maintained silt fences are required, before a Zoning inspection will take place. The silt fences must begin at or above the Vegetative Buffer line. Wire backed silt fences are highly recommended and J-hooks, hay bales, grass mats and seeding shall be installed, as needed, at least 25 feet from the full pond contour (800 feet above MSL for Keowee and 1100 feet above MSL for Jocassee), separating the Buffer from the developed area, until the completion of construction. The County may mandate additions of any or all of these options at any point during construction.

If the silt fences and other measures, listed above, fail to prevent an accumulation of silt and other debris in the Natural Vegetative Buffer, the County shall require the responsible parties to install additional control

measures. These measures shall be installed in a timely manner to prevent any further accumulation.

Silt that has entered the Natural Vegetative Buffer shall be removed if possible and then the area within the Natural Vegetative Buffer shall be stabilized with pine straw, mulch and/or other planted vegetation.

See section "f" for Penalties.

- (vi) View Lanes: View Lane means the portion of a natural buffer utilized and maintained by the property owner to enhance observation and access of the lake and surrounding landscapes. Typically, the vegetation in the View Lane is lower in height and/or smaller in diameter than that found in the rest of the buffer. The View Lane may be up to 15% of the Vegetative Buffer either as one contiguous lane or multiple smaller lanes.
- (vii) Allowed Development within the Vegetative Buffer: Paths of permeable or impermeable construction are permitted within the Natural Vegetative Buffer provided they are no wider than six (6) feet. Turnarounds are permitted within the 15% View Lane. Any path is considered a part of the allowed 15% View Lane. Patios or decks, without permanent vertical features other than those required for safety or building code standards, are permitted but may not be more than 100 square feet and must be part of a contiguous 15% View Lane. Electrical and water lines may be installed through the Natural Vegetative Buffer provided they run within the permitted 15% View Lane and meet all applicable building codes.
- (viii) Vegetation Removal: No trees larger than six-inch caliber at four feet from the ground shall be removed unless certified to be a hazard by a registered forester or arborist. Trees may be limbed up to 50 percent of their height. A removal plan shall be submitted for approval. Invasive species may be removed in such a manner that does minimal damage to surrounding native vegetation. Trees that are clearly dead or dying may be removed with the permission of the Zoning Administrator. Existing vegetation, outside of the allowed 15% View Lane, may be underbrushed. This under-brushing may not utilize herbicides, fertilizers or other chemicals and may not increase run-off throughout the Natural Vegetative Buffer. Vegetation within the allowed 15% View Lane may be maintained to the property owner's standards provided it does not create or contribute to runoff entering the Lake or adjacent properties and the maintenance does not utilize herbicides, fertilizers or other chemicals.
- (ix) Vegetation Mitigation: The following mixture of plants for every 2500 square feet of the Natural Vegetative Buffer shall be required if reestablishing the native vegetation or for mitigation purposes:

- a. Three large maturing shade trees, equally spaced, four-inch or greater caliper at four feet.
- b. Three understory trees, equally spaced, two-inch or greater caliper at four feet.
- c. Six small evergreen trees.
- d. Twenty shrubs or a diverse mix of native plants and unmanaged (uncut below 12 inches and untreated) native grasses where available and suited to the site.
- (x) No new manicured lawns or other managed grasses shall be established within the buffer area. Additionally, no clear cutting or mowing, cultivation activities, fertilization, use of herbicides, fungicides, or pesticides shall occur within the buffer area.
- (xi) In the event that a property owner is unable to establish the said buffer they may request a variance, to be considered at a hearing before the board of zoning appeals, stating the reasons why a buffer cannot be established. The board of zoning appeals of zoning appeals may, in its sole discretion, grant or not grant such variance, for good cause shown.

### (e) Compliance and Conflicts:

Compliance with the requirements of this Section does not nullify a party's duty to comply with other or more stringent regulations, requirements, or guidelines of a Duke Energy company or affiliate, or any local, state, or federal law or other applicable authority

#### (f) Penalties:

The intent of the Natural Vegetative Buffer is to protect the natural and built environment within and surrounding Lakes Keowee and Jocassee. All parties owning, renting, or inhabiting property or working on property within the Lake Overlay are required to work within the intent and the letter of this and all applicable ordinances and standards to protect and enhance the natural and built environments.

A violation of this Article is punishable by fine and/or imprisonment in an amount not to exceed the jurisdictional limits granted to a magistrate's court in Oconee County under South Carolina law. Additionally, building and zoning permits may be revoked, stop work orders issued, and civil fines levied as appropriate under the circumstances. Further, the provisions, including prescriptions, proscriptions, and penalties contained within the International Property Maintenance Code may apply.

### ATTACHMENT A to Ordinance 2017-33

### (SHOWING ADDED AND DELETED LANGUAGE)

Sec. 38-11.1. - Lake overlay district.

- (a) Title: Lake overlay district.
- (b) Definition: The lake overlay is not intended to be a separate zoning district, but shall be assigned to the shoreline areas of Oconee County lakes that are considered by county council to be vital to the economic prosperity and general well-being of all county citizens.
- (c) Intent: This overlay is intended to protect water quality, maintain natural beauty, and limit secondary impacts of new development that may negatively affect the lifestyles of those living near the lakeshore and the general enjoyment of the lakes by all citizens.
- (d) Boundary: The boundaries of the lake overlay district are shown on the Official Oconee County Zoning Map, and are divided into the following sub-districts:
  - (1) Keowee/Jocassee Overlay (Lakes Keowee and Jocassee). The following standards shall apply within 750 feet of the full pond contour of Lake Keowee and Lake Jocassee, to be measured along a perpendicular line from the fullpond contour.

### a. Standards.

- No single-family or multi-family development shall have a net density greater than two dwelling units per acre within the boundary of the overlay.
- 2. No structure constructed in the overlay shall have a building height greater than 65 feet above finished grade. In no circumstance shall the grade elevation be altered beyond that necessary to provide for structural soundness. For the purposes of this section, unless otherwise stated, all dimensions, heights, elevations and other specifications related to structures shall be measured in accordance with adopted building codes.
- Marinas and commercial boat storage shall comply with Duke Energy's regulations and shall not be located within a mile radius of an existing platted and properly recorded subdivision.
- 4. All non-residential projects that have a proposed developed area fully or partially located within the boundaries of the Lake Keowee/Jocassee Overlay shall be subject to a special exception hearing by the board of zoning appeals. The board of zoning appeals shall use Appendix A as a guide and for good cause shown they may waive the strict application of any standard therein.
- Natural vVegetative bBuffer.

- (i) A The Natural Vegetative Buffer shall be established on all waterfront parcels whose property line is located within 25 feet from the full pond contour. Those parcels not meeting this criteria shall be exempt from this standard. A map indicating those parcels to which the standards of this section apply, as well as the status of the establishment of the required Buffer, shall be created and maintained as a layer in the county's Geographic Information System (GIS), and shall be available to the public.
- (ii) The Buffer shall extend to a depth of 25 feet measured along a perpendicular line from the full-pond contour (800 feet above MSL for Keowee and 1100 feet above MSL for Jocassee).; in the event permanent shoreline stabilization, such as rip-rap, retaining walls, is located at the full-pond contour, the buffer may begin at the back of the stabilization, provided the minimum required area is achieved. Shoreline stabilization shall be permitted provided any soil disturbance or other stabilization activities are supervised and approved by the appropriate licensed design professional and submitted to the Zoning Administrator. Right-of-way maintenance activities by all utilities shall be exempt.
- (iii) Motorized equipment will be permitted inside the Natural Vegetative Buffer if:
  - a. required to remove dead or dying trees, as confirmed by a certified arborist, forester or Zoning Administrator
  - b. required for remediation purposes, as permitted by the Zoning Administrator.
  - c. required for construction of the 15% view lane path or permitted patio/deck.
  - d. required for work related to installing permitted electrical/water piping into the Lake.
  - e. Golf carts and similar vehicles are permitted to utilize the path of the permitted 15% View Lane(s)

All structures and landscaping existing at the time of adoption of this chapter shall be considered as permitted and shall not be considered impediments to the buffer. Any new structures or any other new objects that are impediments to the establishment of the required buffer shall be placed outside the natural buffer areas unless the total square footage occupied by the structure, not to exceed 20 percent of the required buffer area, is added to the buffer at another location on the same parcel, provided the resulting buffer area is equal to the required buffer area, and the effectiveness of the buffer is not compromised.

(iv) All structures and landscaping existing at the time of adoption of this chapter shall be considered as permitted and shall not be considered impediments to the Buffer. In order to ensure that the natural buffer is maintained during the development of property a properly installed and maintained silt fence shall be installed 25 feet from the full pond elevation, separating the buffer from the developed area, until the completion of construction. No construction or disturbance shall occur below the silt fence unless it is deemed necessary by a certified arborist to remove diseased trees. Dead trees may be removed with the approval of the zoning administrator. No trees larger than six inch caliber at four feet from the ground shall be removed unless certified to be a hazard by a registered forester or arborist. Trees may be limbed up to 50 percent of their height. A removal plan shall be submitted for approval.

(v) Silt Fences: In order to ensure that the Natural Vegetative Buffer is maintained during the development of property, properly installed, entrenched and maintained silt fences are required, before a Zoning inspection will take place. The silt fences must begin at or above the Vegetative Buffer line. Wire backed silt fences are highly recommended and J-hooks, hay bales, grass mats and seeding shall be installed, as needed, at least 25 feet from the full pond contour (800 feet above MSL for Keowee and 1100 feet above MSL for Jocassee), separating the Buffer from the developed area, until the completion of construction. The County may mandate additions of any or all of these options at any point during construction.

If the silt fences and other measures, listed above, fail to prevent an accumulation of silt and other debris in the Natural Vegetative Buffer, the County shall require the responsible parties to install additional control measures. These measures shall be installed in a timely manner to prevent any further accumulation.

Silt that has entered the Natural Vegetative Buffer shall be removed if possible and then the area within the Natural Vegetative Buffer shall be stabilized with pine straw, mulch and/or other planted vegetation.

See section "f" for Penalties.

No development activity or soil disturbance shall occur in the buffer area, unless permitted by the zoning administrator.

(vi) View Lanes: View Lane means the portion of a natural buffer utilized and maintained by the property owner to enhance observation and access of the lake and surrounding landscapes. Typically, the vegetation in the View Lane is lower in height and/or smaller in diameter than that found in the rest of the buffer. The View Lane may be up to 15% of the Vegetative Buffer either as one contiguous lane or multiple smaller lanes. Shoreline stabilization shall be permitted provided any soil disturbance or other stabilization activities are supervised and approved by the appropriate licensed design professional and submitted to the zoning administrator.

(vii) Allowed Development within the Vegetative Buffer: Paths of permeable or impermeable construction are permitted within the Natural Vegetative Buffer provided they are no wider than six (6) feet. Turnarounds are permitted within the 15% View Lane. Any path is considered a part of the allowed 15% View Lane. Patios or decks, without permanent vertical features other than those required for safety or building code standards, are permitted but may not be more than 100 square feet and must be part of a contiguous 15% View Lane. Electrical and water lines may be installed through the Natural Vegetative Buffer provided they run within the permitted 15% View Lane and meet all applicable building codes.

A map indicating those parcels to which the standards of this section apply, as well as the status of the establishment of the required buffer, shall be created and maintained as a layer in the county's Geographic Information System (GIS), and shall be available to the public.

(viii) Vegetation Removal: No trees larger than six-inch caliber at four feet from the ground shall be removed unless certified to be a hazard by a registered forester or arborist. Trees may be limbed up to 50 percent of their height. A removal plan shall be submitted for approval. Invasive species may be removed in such a manner that does minimal damage to surrounding native vegetation. Trees that are clearly dead or dying may be removed with the permission of the Zoning Administrator. Existing vegetation, outside of the allowed 15% View Lane, may be under-brushed. This underbrushing may not utilize herbicides, fertilizers or other chemicals and may not increase run-off throughout the Natural Vegetative Buffer. Vegetation within the allowed 15% View Lane may be maintained to the property owner's standards provided it does not create or contribute to runoff entering the Lake or adjacent properties and the maintenance does not utilize herbicides, fertilizers or other chemicals.

Natural, existing vegetation is encouraged; however, the following mix of plants shall be required for every 2,500 square feet of vegetative buffer area that is established by planting:

- (1) The following mixture of plants for every 2,500 square feet of natural vegetative buffer shall be required when existing:
  - Three large maturing shade trees, equally spaced, fourinch or greater caliper at four feet.

- Three understory trees, equally spaced, two-inch or greater-caliper at four feet.
- c. Six small evergreen trees.
- d. Twenty shrubs; or
- (2) A diverse mix of native plants and unmanaged (uncut below 12 inches and untreated) native grasses where available and suited to the site.
- (ix) Vegetation Mitigation: The following mixture of plants for every 2500 square feet of the Natural Vegetative Buffer shall be required if reestablishing the native vegetation or for mitigation purposes:
  - Three large maturing shade trees, equally spaced, four-inch or greater caliper at four feet.
  - Three understory trees, equally spaced, two-inch or greater caliper at four feet.
  - c. Six small evergreen trees.
  - d. Twenty shrubs or a diverse mix of native plants and unmanaged (uncut below 12 inches and untreated) native grasses where available and suited to the site.

A view lane of no more than 15 percent of the buffer area shall be permitted in the natural buffer area. Impervious surface no greater than 20 percent of the allowed view lane area is permitted. All impervious surfaces shall be considered part of the view lane. Other structures must be temporary.

- (x) No new manicured lawns or other managed grasses shall be established within the buffer area. Additionally, no clear cutting or mowing, cultivation activities, fertilization, use of herbicides, fungicides, or pesticides shall occur within the buffer area.
- (xi) In the event that a property owner is unable to establish the said buffer they may request a variance, to be considered at a hearing before the board of zoning appeals, stating the reasons why a buffer cannot be established. The board of zoning appeals of zoning appeals may, in its sole discretion, grant or not grant such variance, for good cause shown.

### (e) Compliance and Conflicts:

Compliance with the requirements of this Section does not nullify a party's duty to comply with other or more stringent regulations, requirements, or guidelines of a Duke Energy company or affiliate, or any local, state, or federal law or other applicable authority

### (f) Penalties

The intent of the Natural Vegetative Buffer is to protect the natural and built environment within and surrounding Lakes Keowee and Jocassee. All parties owning, renting, or inhabiting property or working on property within the Lake Overlay are required to work within the intent and the letter of this and all applicable ordinances and standards to protect and enhance the natural and built environments.

A violation of this Article is punishable by fine and/or imprisonment in an amount not to exceed the jurisdictional limits granted to a magistrate's court in Oconee County under South Carolina law. Additionally, building and zoning permits may be revoked, stop work orders issued, and civil fines levied as appropriate under the circumstances. Further, the provisions, including prescriptions, proscriptions, and penalties contained within the International Property Maintenance Code may apply.

### STATE OF SOUTH CAROLINA COUNTY OF OCONEE ORDINANCE 2018-04

AN ORDINANCE AMENDING CHAPTER 38 OF THE OCONEE COUNTY CODE OF ORDINANCES, IN CERTAIN LIMITED REGARDS AND PARTICULARS ONLY, REGARDING SETBACK LANGUAGE FOR COMMERCIAL STRUCTURES; AND OTHER MATTERS RELATED THERETO.

WHEREAS, consistent with the powers granted county governments by S.C. Code § 4-9-25 and S.C. Code § 4-9-30 Oconee County ("County") a body politic and corporate and a political subdivision of the State of South Carolina, acting by and through its governing body, the Oconee County Council (the "County Council"), has the authority to enact regulations, resolutions, and ordinances, not inconsistent with the Constitution and the general law of the State of South Carolina, including the exercise of such powers in relation to health and order within its boundaries and respecting any subject as appears to it necessary and proper for the security, general welfare, and convenience of the County or for preserving health, peace, order, and good government therein; and,

WHEREAS, the County has adopted multiple ordinances for the effective, efficient governance of the County, which, subsequent to adoption, are codified in the Oconee County Code of Ordinances (the "Code of Ordinances"), as amended; and,

WHEREAS, the County is authorized by Section 4-9-30(9) and Chapter 29 of Title 6 of the South Carolina Code of Laws, among other sources, to impose land use restrictions and development standards in the unincorporated areas of the County; and,

WHEREAS, County Council recognizes that there is a need to revise the law of the County to meet the changing needs of the County and that there is a need to amend, specifically, certain sections of Chapter 38 of the Code of Ordinances involving setback requirements as relate to commercial structures in the Control Free District; and,

WHEREAS, County Council has therefore determined to modify Chapter 38 of the Code of Ordinances and to affirm and preserve all other provisions of the Code of Ordinances not specifically, or by implication, amended hereby.

NOW, THEREFORE, it is hereby ordained by the Oconee County Council, in meeting duly assembled, that:

1. Section 38-10.2 of Chapter 38 of the Code of Ordinances, entitled *Control Free District (CFD)*, is hereby revised, rewritten, and amended to read as set forth in Attachment A, which is attached hereto and hereby incorporated by reference as fully as if set forth verbatim herein.

- 2. County Council hereby declares and establishes its legislative intent that Attachment A become the applicable zoning provisions of the County, or parts thereof, with regard to the sections amended by Attachment A, from and after its adoption, states its intent to so adopt Attachment A, and directs that a public hearing thereon be undertaken by County Council or the Oconee County Planning Commission, in accord with and as required by Section 6-29-760 and by Section 4-9-130, South Carolina Code, 1976, as amended.
- 3. Should any part or provision of this Ordinance be deemed unconstitutional or unenforceable by any court of competent jurisdiction, such determination shall not affect the rest and remainder of this Ordinance, all of which is hereby deemed separable.
- 4. All ordinances, orders, resolutions, and actions of County Council inconsistent herewith are, to the extent of such inconsistency only, hereby repealed, revoked, and rescinded. However, nothing contained herein, or in the attachment hereto, shall cancel, void, or revoke, or shall be interpreted as cancelling, voiding, or revoking, ex post facto, in any regard any prior performance standard, zoning or rezoning acts, actions, or decisions of the County or County Council based thereon, which were valid and legal at the time in effect and undertaken pursuant thereto, in any regard.
- 5. All other terms, provisions, and parts of the Code of Ordinances, and specifically, but without exception, the remainder of Section 38-10.2 of Chapter 38, not amended hereby, directly or by implication, shall remain in full force and effect.
- 6. This Ordinance shall take effect and be in full force and effect from and after third reading and enactment by County Council.

| ORDAINE            | <b>D</b> in meeting, duly assemb | led, this day of     | , 2018. |
|--------------------|----------------------------------|----------------------|---------|
| ATTEST:            |                                  |                      |         |
| Katie D. Smith     |                                  | Edda Cammick         |         |
| Clerk to Oconee Co | ounty Council                    | Chair, Oconee County | Council |
| First Reading:     | January 16, 2018                 |                      |         |
| Second Reading:    | February 6, 2018                 |                      |         |
| Third Reading:     |                                  |                      |         |
| Public Hearing:    |                                  |                      |         |

## ATTACHMENT A To Ordinance 2018-04

### Sec. 38-10.2. - Control free district (CFD).

The control free district is intended to be the initial zoning district for all parcels within the jurisdiction at the time of initial adoption of zoning in Oconee County, only; any parcel subsequently rezoned to any other district shall not be a part of the control free district at any future date.

### Dimensional requirements:

|                                 |                                     | Density and Lot                                     | Size                | M<br>Re                | Max.<br>Height            |                          |                          |                              |
|---------------------------------|-------------------------------------|---|---------------------|------------------------|---------------------------|--------------------------|--------------------------|------------------------------|
| Residential Uses  Min. Lot Size |                                     | Lot Size  | Max.<br>Density     | Min.<br>Width<br>(ft.) | Front<br>Setback<br>(ft.) | Side<br>Setback<br>(ft.) | Rear<br>Setback<br>(ft.) | Structure<br>Height<br>(ft.) |
|                                 | N/A                                 | Greater than or equal to ½ acre                     | N/A                 | N/A                    | 25                        | 5                        | 10                       | 65                           |
|                                 | N/A                                 | Less than ½ acre to greater than or equal to ¼ acre | N/A                 | N/A                    | 15                        | 5                        | 5                        | 65                           |
|                                 | N/A                                 | Less than ¼ acre                                    | N/A                 | N/A                    | 10                        | 5                        | 5                        | 65                           |
|                                 |                                     | Minimum Lot S                                       | M<br>Re             | Max.<br>Height         |                           |                          |                          |                              |
| Nonresidential                  | Min.<br>Lot Size                    | Lot Size  | Min.<br>Width (ft.) |                        | Front<br>Setback<br>(ft.) | Side<br>Setback<br>(ft.) | Rear<br>Setback<br>(ft.) | Structure<br>Height<br>(ft.) |
| Uses                            | N/A Greater than or equal to ½ acre |   | N/A                 |                        | 25                        | 5                        | 10                       | 65                           |
|                                 | N/A                                 | Less than ½ acre to greater than or equal to ¼ acre |                     | N/A                    |                           | 5                        | 5                        | 65                           |
|                                 | N/A                                 | Less than ¼ acre                                    | N/                  | /A                     | 10                        | 5                        | 5                        | 65                           |

These setback requirements shall not apply to subdivision plats that were recorded in the Office of the Oconee County Register of Deeds prior to May 7, 2002.

Setback requirements do not apply to lot lines separating dwelling units which are part of a multi-family housing structure (e.g., townhouses).

As to multi-family housing structures located on one lot (e.g., duplexes or apartments), setback requirements apply only to the exterior perimeter wall of the entire structure.

Setback requirements do not apply to lot lines separating commercial units which are part of a multi-unit commercial structure (e.g., a strip mall).

As to multi-unit commercial developments located on one lot (e.g. traditional mails, town centers, or mixed-use developments) setback requirements apply only to the exterior perimeter wall of an entire structure.

### AGENDA ITEM SUMMARY OCONEE COUNTY, SC

### COUNCIL MEETING DATE: February 6, 2018 COUNCIL MEETING TIME: 6:00

### ITEM TITLE [Brief Statement]:

RESOLUTION R2018-03: "A RESOLUTION EXPRESSING INTENT TO CEASE COUNTY MAINTENANCE ON, AND TO AUTHORIZE COUNTY CONSENT TO JUDICIAL ABANDONMENT OF, EMMANUEL CHURCH DRIVE, AN OCONEE COUNTY PUBLIC ROAD; AND OTHER MATTERS RELATED THERETO."

#### **BACKGROUND DESCRIPTION:**

Resolution 2018-03 will establish the County's intent to abandon County maintenance of Emmanuel Church Drive and proclaim the County's consent to its judicial abandonment as a public road, as requested by the owners of adjacent property, and as recommended by staff and the Oconee County Transportation Committee.

### SPECIAL CONSIDERATIONS OR CONCERNS [only if applicable]:

None

### FINANCIAL IMPACT [Brief Statement]:

Check Here if Item Previously approved in the Budget. No additional information required.

Approved by:

Finance

### COMPLETE THIS PORTION FOR ALL GRANT REQUESTS:

Are Matching Funds Available: Yes / No If yes, who is matching and how much:

Approved by:

Grants

#### **ATTACHMENTS**

None

### **STAFF RECOMMENDATION [Brief Statement]:**

It is staff's recommendation that Council take pass Resolution 2018-03

Council has directed that they receive their agenda packages a week prior to each Council meeting, therefore, Agenda Items Summaries must be submitted to the Administrator for his review/approval no later than 12 days prior to each Council meeting. It is the Department Head / Elected Officials responsibility to ensure that all approvals are obtained prior to submission to the Administrator for inclusion on an agenda.

# STATE OF SOUTH CAROLINA OCONEE COUNTY RESOLUTION R2018-03

A RESOLUTION EXPRESSING INTENT TO CEASE COUNTY MAINTENANCE ON, AND TO AUTHORIZE COUNTY CONSENT TO JUDICIAL ABANDONMENT OF, EMMANUEL CHURCH DRIVE, AN OCONEE COUNTY PUBLIC ROAD; AND OTHER MATTERS RELATED THERETO.

WHEREAS, Emmanuel Church Drive (the "Road") is currently a public road that is maintained by Oconee County. See the Staff Report of Findings, prepared by Kyle Reid, dated January 5, 2018 ("Staff Report"), attached hereto as Exhibit "A" and incorporated herein by reference; and

WHEREAS, on August 14, 2017, Oconee County Roads and Bridges Department received a letter from Mark Welch, the only resident with a dwelling on Emmanuel Church Drive, requesting the abandonment of the Road from county maintenance; and

WHEREAS, the Oconee County Roads and Bridges Department has contacted all owners of real property abutting the Road (hereinafter referred to as "Owners"), and all Owners have expressed their desire that the County abandon the Road ("the Road to be Abandoned"); and

WHEREAS, the Road to be Abandoned begins at the intersection of the Road and Broadway Street and terminates at 696 Emmanuel Church Drive, TMS# 210-00-01-037, as shown on Attachment 2 to Exhibit "A"; and

WHEREAS, with respect to the Road to be Abandoned, Oconee County has complied with § 26-9 of the Oconee County Code of Ordinances pertaining to cessation of maintenance and consent to judicial abandonment of Oconee County public roads; and

WHEREAS, none of the procedures undertaken by Oconee County have shown a need for the Road to be maintained by Oconee County or to remain a public road, and the Oconee County Transportation Committee and Oconee County staff have recommended that Oconee County consent to judicial abandonment; and

WHEREAS, in accordance with § 26-9 of the Oconee County Code of Ordinances, an Owner (or Owners) must fully comply with all applicable laws for judicial abandonment of a public road, including, without limitation, S.C. Code § 57-9-10, et seq., (providing all required notices and service of process to interested parties in accordance with applicable law and filing a proper petition with a court of competent jurisdiction); and

WHEREAS, Oconee County, a body politic and corporate and a political subdivision of the State of South Carolina, acting by and through its County Council, desires to express its intent to cease maintenance of the Road to be Abandoned, contingent on the understanding and qualification that such abandonment and closure will be at no expense or prejudice to Oconee County and so long as the Owner(s) meet the requirements set forth in § 26-9 of the Oconee County Code of Ordinances and South Carolina state law; Oconee County further desires to express its intent to authorize consent to judicial abandonment of the Road.

NOW, THEREFORE, be it resolved by the Oconee County Council, in meeting duly assembled, that:

- Oconee County, acting by and through its County Council, hereby declares and establishes its intent
  that Oconee County will no longer maintain the Road to be Abandoned, which begins at the
  intersection of the Road and Broadway Street and which terminates at 696 Emmanuel Church Drive,
  TMS# 210-00-01-037, as shown on Attachment 2 to Exhibit "A."
- 2. So long as the Owner(s) fully comply with all applicable laws, including § 26-9 of the Oconee County Code of Ordinances and S.C. Code § 57-9-10, et seq., and contingent on the understanding and qualification that such abandonment and closure will be at no expense or prejudice to Oconee County,


R2018-03

- Oconee County consents to the judicial abandonment and closure of Emmanuel Church Drive as specifically set forth above.
- 3. All orders and resolutions in conflict herewith are, to the extent of such conflict only, repealed and rescinded.
- 4. Should any part or portion of this resolution be deemed unconstitutional or otherwise unenforceable by any court of competent jurisdiction, such finding shall not affect the remainder hereof, all of which is hereby deemed separable.
- 5. This resolution shall take effect and be in force immediately upon enactment.

| RESOLVED in meeting du                     | aly assembled, this of                 | , 2018. |
|--|--|---------|
| ATTEST:                                    |  |         |
| Clerk to Oconee County Council Katie Smith | Edda Cammick<br>Chair, Oconee County C | ouncil  |

### Exhibit A





Public Works Complex 15022 Wells Highway Scheen SC 29678

Phone: 864-886-1072 Fex: 864-886-1071

E-mail kreck/roconeesc.com



### EXHIBIT A

January 5, 2018

Glen Hart, Chairman Oconee County Transportation Committee

Re: Emmanuel Church Drive (SE-341) Road Abandonment

Mr. Hart:

On August 14, 2017 Oconee County Roads and Bridges received a letter from Mark Welch of 696 Emmanuel Church Drive – Newry, SC requesting the abandonment of the road from county maintenance (Attachment 1). Mr. Welch is the only resident on the road, and there are two properties that border the road.

At the direction of the Transportation Committee in the October 10, 2017 meeting staff was directed to conduct an investigation per October County Code of Ordinances Section 26-9.

It is our findings of that investigation that find the road has been and currently is a county maintained road (Attachment 2). The road is used by the general public. The road is maintained by prescriptive easement. A sign was placed at the road for thirty days posting the proposed abandonment and soliciting comments (Attachment 3). No comments were received. The other property owner along the road was contacted by phone and expressed that he did not have an issue with the proposed abandonment of the road from county maintenance.

It is staff's recommendation that Transportation Committee honor the request to abandon the entire portion of Emmanuel Church Drive from county maintenance.

Should you have any further questions, please do not hesitate to contact our office at 864-886-1072.

Cordially.

W. Kyle Reid

Assistant Director of Public Works

Oconce County

Roc'd 8/18/17 Attachment /

Mark Welch 696 Emmanuel Church Drive Newry, SC 29665 8/14/17

Mr. Kyle Reid Oconee Roads & Bridges

Mr. Reid,

I would appreciate it if you could start proceedings to abandon Emmanuel Church Drive in Newry as per our previous discussions. Please keep me informed of your progress & anything I might need to do to facilitate said abandonment.

Thank-you for your help on this matter,

Mark Welch

mdwelch27@att.net

(864) 982 - 2538

PS: The mailing address is PO Box 178 Newry, SC 29665

### Work Order 55705

| Issue:   | Other Sign Issue   | Status:  | Planned   |
|--|--|--|---|
|  | Other Activity   | Priority:  | <del></del>   |
| Asset Type:  | Other Sign   | Scheduled:   |   |
|  | EMMANUEL CHURCH  | Start Date:  |   |
|  | DR (SE-341)  |  |   |
|  | Seneca   | Stop Date:   | <u></u>   |
| Assigned To:   |  | In City:   | No  |
| Department:  | Signs  | Transaction Date   |   |
|  |  |  | 9:35:03 AM  |
| Entered By:  | dmoore   | Notes:   | Install the ROAD<br>ABANDONMENT notice<br>sign near the entrance<br>and leave it there for a<br>minimum of 30 days. |
| Details:   | KYLE REID  |  | minimum of 30 days.   |
| Directions:  |  | N NEWRY RD, CONT   |   |
| Request Informat   | CLEMSON HWY LEFT OF<br>ST, WILL BE ON LEFT P                             | N NEWRY RD, CONT<br>PAST PACIFIC DR  | INUE ONTO BROADWAY  |
| Request Informat   | CLEMSON HWY LEFT OF<br>ST, WILL BE ON LEFT P                             | N NEWRY RD, CONT<br>PAST PACIFIC DR  | INUE ONTO BROADWAY  |
| Request Informat<br>Labor Information  | CLEMSON HWY LEFT OF<br>ST, WILL BE ON LEFT P                             | N NEWRY RD, CONT<br>PAST PACIFIC DR<br>Equipment Informa<br>ID / Description | INUE ONTO BROADWAY  |
| Request Informat<br>Labor Information  | CLEMSON HWY LEFT OF ST, WILL BE ON LEFT Prion  Standard Hrs Overtime Hrs | N NEWRY RD, CONT<br>PAST PACIFIC DR<br>Equipment Informa<br>ID / Description | INUE ONTO BROADWAY  |
| Request Informat<br>Labor Information  | CLEMSON HWY LEFT OF ST, WILL BE ON LEFT Prion  Standard Hrs Overtime Hrs | N NEWRY RD, CONT<br>PAST PACIFIC DR<br>Equipment Informa<br>ID / Description | INUE ONTO BROADWAY  |
| Request Informat<br>Labor Information  | CLEMSON HWY LEFT OF ST, WILL BE ON LEFT PRIOR Standard Hrs Overtime Hrs  | N NEWRY RD, CONT<br>PAST PACIFIC DR<br>Equipment Informa<br>ID / Description | INUE ONTO BROADWAY  |
| Request Informat<br>Labor Information  | CLEMSON HWY LEFT OF ST, WILL BE ON LEFT PRIOR Standard Hrs Overtime Hrs  | N NEWRY RD, CONT<br>PAST PACIFIC DR<br>Equipment Informa<br>ID / Description | INUE ONTO BROADWAY  |
| Request Informat<br>abor Information   | CLEMSON HWY LEFT OF ST, WILL BE ON LEFT PRIOR Standard Hrs Overtime Hrs  | N NEWRY RD, CONT<br>PAST PACIFIC DR<br>Equipment Informa<br>ID / Description | INUE ONTO BROADWAY  |
| Request Informat<br>Labor Information  | CLEMSON HWY LEFT OF ST, WILL BE ON LEFT PRIOR Standard Hrs Overtime Hrs  | N NEWRY RD, CONT<br>PAST PACIFIC DR<br>Equipment Informa<br>ID / Description | INUE ONTO BROADWAY  |
| Request Informat<br>Labor Information  | CLEMSON HWY LEFT OF ST, WILL BE ON LEFT PRIOR Standard Hrs Overtime Hrs  | N NEWRY RD, CONT<br>PAST PACIFIC DR<br>Equipment Informa<br>ID / Description | INUE ONTO BROADWAY  |
| Request Information Labor Information Info | CLEMSON HWY LEFT OF ST, WILL BE ON LEFT PRIOR Standard Hrs Overtime Hrs  | N NEWRY RD, CONT<br>PAST PACIFIC DR<br>Equipment Informa<br>ID / Description | INUE ONTO BROADWAY  |
| Request Information Informatio | CLEMSON HWY LEFT OF ST, WILL BE ON LEFT Prion Standard Hrs Overtime Hrs  | N NEWRY RD, CONT<br>PAST PACIFIC DR<br>Equipment Informa<br>ID / Description | INUE ONTO BROADWAY  |

### Work Order 55706

|                  |  | •   |
|------------------|--|---|
| Other Sign Issue | Status:  | Planned   |
|                  | Priority:  |   |
|                  | Scheduled:   |   |
| EMMANUEL CHURCH  | Start Date:  |   |
| DR (SE-341)      |  |   |
| Seneca           | Stop Date:   |   |
| Class            | In City:   | No  |
| Signs            | Harisaction Date   | 9:42:32 AM  |
| dmoore           | Notes:   | retrieve the ROAD ABANDONMENT notic sign after it has been installed a minimum of 30 days.  |
| kyle rreid       |  | Jo 0075.  |
|                  | Saviament Informa  | hion  |
|                  | ID / Description   | Total Hours Used  |
|                  | **** * * *****************************   |   |
|                  |  |   |
| )                |  |   |
|                  |  |   |
|                  |  |   |
|                  |  |   |
|                  |  |   |
|                  |  |   |
|                  |  |   |
|                  |  |   |
| $O = I^{\perp}$  | A.: : 1  |   |
| Dany Gul         | <b>ZZ:</b> Date: _//-  | <i>Lጟ・</i> /7   |
|                  | DR (SE-341) Seneca  Signs dmoore  kyle rreid  NORTH ON ROCHESTE CLEMSON HWY LEFT OF ST, WILL BE ON LEFT OF ST, WIL | Other Activity Priority: Other Sign Scheduled: EMMANUEL CHURCH Start Date: DR (SE-341) Seneca Stop Date: In City: Signs Transaction Date  dmoore Notes:  kyle rreid  NORTH ON ROCHESTER HWY FROM SENECA CLEMSON HWY LEFT ON NEWRY RD, CONTI |

Print Date: 10/11/2017

|  | 0 0                     |                            | SUL         | sı          | Ę           |                         | Edda<br>Cammick  | Wayne<br>McCall                    | Paul<br>Cain                         | Julian<br>Davis            | Glenn<br>Hart                                   |                                   |                               |
|--|-------------------------|----------------------------|-------------|-------------|-------------|-------------------------|--|------------------------------------|--------------------------------------|----------------------------|---|-----------------------------------|-------------------------------|
| o  | 0 0                     | n.                         | Ē           | Ē           | E E         | Meeting                 | 2015-2018  | 2017-2020                          | 2015-2018                            | 2017-2020                  | 2017-2020                                       | 2015-2018                         | 2017-2020                     |
| Boards & Commissions   | State<br>Code<br>Refere | Reps<br>[DX-At<br>Large]   | Co-Terminus | Term Limits | 4 Year Term | Date to<br>Appoint      | District I   | District II                        | District<br>III                      | District<br>IV             | District V                                      | At Large                          | At Large                      |
| Aeronautics Commission   | 2-262                   | 5-2                        | YES         | 2X          | YES         | Jan -<br>March          | Randy Renz<br>[2]  | David Bryant<br>[1]                | Edward<br>Perry [2]                  | Marion Lyles<br>[1]        | Ronald<br>Chiles [2]                            | A. Brightwell<br>[1]              | Michael Gra<br>[<1]           |
| Ag. Advisory Board   | 2016-17                 | 5-2                        | YES         | n/a         | YES         | Jan -<br>March          | Debbie<br>Sewell [<1]  | Doug<br>Hollifield [<1]            | Sandra Gray<br>[1]                   | Ed Land<br>[<1]            | Vickie<br>Willoughby [<1]                       | Kim Alexander<br>[<1]             | Rex Blanton<br>[<1]           |
| Arts & Historical<br>Commission  | 2-321                   | 5 - 2                      | YES         | 2X          | YES         | Jan -<br>March<br>Jan - | Bette<br>Boreman [1]   | Libby<br>Imbody [1]<br>Gwen        | Mariam<br>Noorai [1]<br>Bill Gilster | Tony<br>Adams [1]<br>Marty | Stacy<br>Smith                                  | Shawn<br>Johnson [1]<br>Josh Lusk | Janet<br>Gorman [1<br>Charles |
| Board of Zoning Appeals  | 38-6-1                  | 5-2                        | YES         | 2X          | YES         | March                   | Medford [2]  | Fowler [1]                         | [1]                                  | McKee [<2]                 | OPEN  | [1]                               | Morgan [<1                    |
| Building Codes Appeal<br>Board   |                         | 5-0                        |             | 2X          | YES         | Jan -<br>March          | George<br>Smith [1]  | Matt<br>Rochester [1]              | Bob<br>DuBose [2]                    | Kevin<br>Knight            | Kenneth<br>Owen                                 |                                   |                               |
| Conservation Bank Board  | 2-381                   | Appoint<br>Categ<br>Prefer | loca        | 2X          | YES         | Jan -<br>March          | Shea Airey<br>[2]  | OPEN                               | Jennifer<br>Moss [1]                 | Marvin<br>Prater [2]       | Frank Ables<br>[1]                              | Richard<br>Cain [2]               | Frances<br>Rundlett [1]       |
| Destination Oconee<br>Action Committee                                 | n/a                     | 5-2                        | n/a         | n/a         | n/a         | n/a                     | David<br>Washburn  | Luther Lyle<br>[2]                 | Al<br>Shadwick                       | Matthew<br>Smith [1]       | Bob Hill<br>[2]                                 | Robert<br>Moore                   | Hal Welch<br>[2]              |
| PRT Commission (members up<br>for mappointment due to initial stagger) | 6-4-25<br>2-381         | Appoint<br>Indus           |             | 2X          | YES         | Jan -<br>March          | I I I COLVERNO CONTRACTOR PROP   | h[1]; Andrew<br>(evin Evans [      | ANALOS GOS DO PERSONALISMO           | 10000000 TANDERS           | se [2], Rick I<br>ike Wallace [                 |                                   | Darlene<br>Greene             |
| Scenic Highway<br>Committee  | 26-151                  | 0-2                        | YES         | 2X          | YES         | Jan -<br>March          |  |                                    |                                      |                            |   | Scott Lusk<br>[1]                 | Staley<br>Powell [1]          |
| Library Board  | 4-9-35 / 18<br>1        | 0 - 9                      | YES         | 2X          | YES         | Jan -<br>March          |  | n [P, 1.15]; M.<br>; W. Caster [2, |                                      |                            | ett [1.17]; A. Gr<br>L. Martin [P[1.<br>Morriso | 17]]; A. Sudde                    |                               |
| Planning Commission  | 6-29-310<br>32-4        | 5-2                        | YES         | N/A         | YES         | Jan -<br>March          | Brad Kisker  | Andrew<br>Gramling [1]             | Alex Vassey                          | Frankie<br>Pearson [1]     | Stacy Lyles [1]                                 | Gwen<br>McPhail                   | Mike<br>Johnson               |
| Anderson-Oconee Behavioral<br>Health Services Commission               | 2-291                   | 0 - 7                      | YES         | 2X          | 3 yr        | N/A                     | Steve Jenkins [1], Harold Alley [1], Louis Holleman [1], Wanda Long [1], Priscilla Tay Joan Black [1], Jere DuBois [1] BHS contacts Council w/recommendations when seats of  |                                    |                                      |                            |   |                                   |                               |
| Capital Project Advisory<br>Committee (end 1.17)                       | it, la                  | Hill                       | illo.       |             |             | - Albertage             | THE SHEA   |                                    | erth MCCCC<br>Computed to            | NET CUNNE                  |   | Treat I                           |                               |
| Oconee Business Education<br>Partnership                               | N/A                     | N/A                        | NO          | N/A         | NO          | January                 | Mr. Julian Da  | avis. District l'                  | v                                    |                            |   |                                   |                               |
| Oconee Economic Alliance   | N/A                     | N/A                        | NO          | N/A         | NO          | January                 | Mr. Paul Cai   | n, Council; M                      |                                      | ler, Administr             | ator; Mr. Sam                                   | my Dickson                        |                               |
| Ten At The Top [TATT]  |                         |                            | 1           | NO          | NO          | January                 | Mr. Dave Eld   | Iridge                             |                                      |                            |   |                                   |                               |
| ACOG BOD   |                         |                            |             | N/A         | NO          | January                 | The second secon |                                    | k [yearly]; 2<br>ster, Minority      | yr terms<br>Rep: Bennie    | Cunningham                                      |                                   |                               |
| Worklink Board   |                         |                            |             |             |             | N/A                     | Worklink cor   | tacts Council                      | w/ recomme                           | ndations whe               | n seats open                                    | [Current: B.                      | Dobbins]                      |
| # ] - denotes term. [<2] denotes a r                                   |                         |                            |             |             | nd less     | than one half o         | of an additional te  | rm making them                     | eligible for one                     | additional appoin          | tment.  |                                   |                               |
| SHADING = reappointment reques   | sted - ques             | tionnaire                  | on file)    |             |             |                         | Denotes Indivi   | dual who DOES                      | NOT WISH TO                          | BE REAPPOINT               | ED  |                                   |                               |

### NOTES RECREATION REVIEW TASK FORCE January 16, 2018

### Development of Priorities for Inclusion of Strategic Plan

The idea for the development of priorities for this year's process for establishing the strategic planning goals was for the committees to discuss the goals for the upcoming year based on their respective topics.

### City Budget Review

### Ms. Terry Swain / Fair Oak Youth Center

- · Helping decide what we need to do in planning for recreation programs
- In need of lights and Recreation Director

### Mr. Brian Ramey & Mr. Herb Poole / Westminster

- Budget
- Provide services for citizens

### Ms. Janet Hartman / Destination Oconce

- · Projects
- Assess the needs

### Mr. Phil Shirley / Parks, Recreation, & Tourism [PRT] Director

- Money issue
- · Determining goal of County Council and how they want to assist

### Mr. Rick Lacey / Seneca

- Budget
- Give back to the County participants and they are getting everything that city participants get

### Lt. Mark Lyles, Sheriff Mike Crenshaw, & Corporal Charles Mulwee / Oconee County Sheriff's Office

- Children & family of Oconce County
- Friendship & learning good discipline in sports

### Mr. Travis Oliver / Salem

- Do not have a facility that Salem maintains
- · DAR allows them to use gym and ball field

### Mr. John Galbreath / Walhalla

- Improve the recreation department
- Budget

### Mr. Brent Taylor / Walhalla

- Opportunity to partner with the cities or independent organizations
- Develop a plan

### Derek Burdette / Fair Play / Oakway

- Most participants in recreation do not live in the cities
- Take burden off of city taxpayers

### **Recommendations to Council**

- Funding for out of county residents
- All Star teams
- Funding level

### **Next Meeting:**

The next meeting will be at 3:30 p.m. on Tuesday, February 20, 2018 at the Oconee County Council Chambers, 415 South Pine Street, Walhalla, SC 29691.

From: Katie Smith

Sent: Tuesday, January 16, 2018 2:47 PM

To: 'classadmgr@upstatetoday.com'

Subject: RE: Classified Ad# 23897 Confirmation

### Looks good; thanks!

Katie D. Smith
Clerk to Council
Oconee County
415 S. Pine St. Walhalla
864.718.1023
Fx. 864.718.1024
ksmith@oconeesc.com

CONFIDENTIALITY NOTICE: This e-mail message, including any attachments, is for the sole use of the intended recipient(s) and may contain confidential, proprietary, and/or privileged information protected by law. If you are not the intended recipient, you may not read, use, copy, or distribute this e-mail message or its attachments. If you believe you have received this e-mail message in error, please contact the sender by reply e-mail or telephone immediately and destroy all copies of the original message.


From: classadmgr@upstatetoday.com [mailto:classadmgr@upstatetoday.com]

Sent: Tuesday, January 16, 2018 12:02 PM

To: Katie Smith

Subject: Classified Ad# 23897 Confirmation

Please let me know if you approve this ad to run tomorrow 1/17/18. Thanks! Kelsie Beebe



Classified Advertisi

OCONEE COUNTY COUNCIL 415 S PINE ST WALHALLA, SC 29691

Acct#:63488 Ad#:23897 Phone#:864-718-1023 Date:01/16/2018

Salesperson: KBEEBE

Classification: Legals

Ad Size: 1.0 x 2.40

### **Advertisement Information:**

| Description | Start      | Stop       | Ins. | Cost/Day | Total |
|-------------|------------|------------|------|----------|-------|
| The Journal | 01/17/2018 | 01/17/2018 | 1    | 35.84    | 35.84 |

**Payment Information:** 

Date:

Order#

Type

01/16/2018

23897

**BILLED ACCOUNT** 

Total Amount: 35.84 Amount Due: 35.84

Comments: OCONEE COUNTY COUNCIL - NOTICE OF PUBLIC HEARING - ORDINANCE 2017-32

Attention: Please return the top portion of this invoice with your payment including account and ad number.

### Ad Copy

NOTICE OF PUBLIC HEARING
There will be a public hearing on
Tuesday, February 6, 2018 at 6pm in
Oconee County Council Chambers
located at 415 South Pine Street,
Walhalla, SC 29691 for the following
ordinance:

STATE OF
SOUTH CAROLINA
OCONIEC COUNTY
ORGANICE AUTHORIZING
THE EXECUTION AND DELIVERY
OF A RESIDENTIAL LEASE
AGREEMENT BETWEEN OCONEE
COUNTY AS LESSEE FOR CERTAIN REAL PROPERTY, INCLUDING ALL IMPROVEMENTS THEREON, LOCATED AT 207 CROOKS
ROAD, SENECA, SOUTH CAROLINA; AND OTHER MATTERS RELATED THE RETO.

the carpet and door panels, Asking ... \$4,000/090 Call 864-356-4695



01 Mercury Grand Marquis 61K miles, \$4,500. Pete's Auto 402 S. Oak St. · Seneca Call 882-1467



03 CADILLAC DEVILLE 88k miles \$4,900 Peta's Auto 402 S. Oak St. Senoca · 864-882-1467



04 LEXUS L8430 147k miles \$12,500. Pole's Auto 402 S. Oak St. Seneca - 864-882-1487



06 Chevrolet Monte Carlo 35K miles, \$12,000 Pete's Auto 402 South Oak Street Seneca - 884-882-1467



2010 Cadillac SRX Lioxury, 45K miles, \$16,500, Pete's Auto 402 S. Oak St. · Seneca Call 882-1467



93 Buick Roadmaster 116K miles "Reduced... \$5.500" Pete's Auto 402 Oak Street · Seneca Call 882-1467

### M LEGAL NOTICES

### LEGALS

NOTICE OF PUBLIC HEARING NOTICE OF PUBLIC HEARING
There will be a public ligaring on
Theselay, February 6, 2018 at 8 mm in
Ocches County Council Chambers
located at 415 South Pine Streat,
Walbata, SC 29881 for the following

STATE OF SOUTH CAROLINA

OCONEC COUNTY
Ordinance 2017/39

AN ORDINANCE AUTHORIZING
THE EXECUTION AND DELIVERY
OF A RESIDENTIAL LEASE
AGREEMENT BETWEEN OCONEC
COUNTY AS LESSEE FOR CENTANN REAL PROPERTY, NOCUOING ALL IMPROVEMENTS THEREON, LOCATED AT 207 CROOKS ON, LOCATED AT 207 CHOCKS ROAD, SENECA SOUTH CAROLL-NA, AND OTHER MATTERS RELA-TED THERETO.

Toure will be a public hearing on Tuesday, February 6, 2018 at 8pm in Coones County Council Chembers located at 415 South Pine Street Walhala, SC 29831 for the following

STATE OF SOUTH CAROLINA OCONEE COUNTY Ordinance 2017-33

ORDINANCE AN ORDINANCE AMENDING CHAPTER 38 OF THE OCONES CHAPTER 38 OF THE OCONES COUNTY CODE OF ORDINANCES, IN CERTAIN LIMITED REGARDS AND PARTICULARS ONLY, REGARDING THE LAKE OVERLAY OSTRICT WITH PARTICULAR REFERENCE BEING MADE TO THE NATURAL VEGETATIVE BUFFER, AND OTHER MATTERS RELATED THERETO.

NOTICE OF SALE C/A #2010 CP-37-00416 STATE OF SOUTH CAROLINA



### CONSTRUCTIO



### Construction & Roofit

- Painting
- · Roofing
- · Vinyl Siding
- · Power Washing
- Deck & Dock Restoration
- · Gutter & Roof Cleaning
- · Soffit Cleaning
- · Windows

Residential & Commercial Licensed & Insured

10% off for Existing Customars & Senior Citizens

864.784.1148 cours.proges@gmail.com

### CARPET

BLUE RIDGE CARPET We Will Not Be Undersold

Carpet Remnants 1/2 Price! strong at \$2999

864.885.0667 1535 Blue Ridge Blvd, Sepera, SC

### FIREPLACE

A Touch of Fire. Gas Logs & Fireplace Services

### **PUBLISHER'S AFFIDAVIT**

STATE OF SOUTH CAROLINA COUNTY OF OCONEE

OCONEE COUNTY COUNCIL

IN RE: OCONEE COUNTY COUNCIL - NOTICE OF PUBLIC HEARING - ORDINANCE 2017-32

BEFORE ME the undersigned, a Notary Public for the State and County above named, This day personally came before me, Hal Welch, who being first duly sworn according to law, says that he is the General Manager of THE JOURNAL, a newspaper published Tuesday through Saturday in Seneca, SC and distributed in Oconee County, Pickens County and the Pendleton area of Anderson County and the notice (of which the annexed is a true copy) was inserted in said papers on 01/17/2018 and the rate charged therefore is not in excess of the regular rates charged private individuals for similar insertions.

Nal Welch General Manager

Subscribed and sworn to before me this 01/17/2018

Jennifer A. White Notary Public

State of South Carolina

My Commission Expires July 1, 2024

JENNIFER A WHITE
NOTARY PUBLIC
State of South Carolina
My Commission Expires July 1, 2024

From:

Katie Smith

Sent: To: Tuesday, January 16, 2018 2:46 PM 'classadmgr@upstatetoday.com'

Subject:

RE: Classified Ad# 23898 Confirmation

Looks good; thanks!

Katie D. Smith Clerk to Council Oconee County 415 S. Pine St. Walhalla 864.718.1023 Fx. 864.718.1024 ksmith@oconeesc.com

CONFIDENTIALITY NOTICE: This e-mail message, including any attachments, is for the sole use of the intended recipient(s) and may contain confidential, proprietary, and/or privileged information protected by law. If you are not the intended recipient, you may not read, use, copy, or distribute this e-mail message or its attachments. If you believe you have received this e-mail message in error, please contact the sender by reply e-mail or telephone immediately and destroy all copies of the original message.

From: classadmgr@upstatetoday.com [mailto:classadmgr@upstatetoday.com]

Sent: Tuesday, January 16, 2018 12:07 PM

To: Katie Smith

Subject: Classified Ad# 23898 Confirmation

Please let me know if you approve this ad to run tomorrow 1/17/18. Thanks! Kelsie Beebe



Classified Advertisi

OCONEE COUNTY COUNCIL 415 S PINE ST WALHALLA, SC 29691

Acct#:63488 Ad#:23898 Phone#:864-718-1023 Date:01/16/2018

Salesperson: KBEEBE

Classification: Legals

Ad Size: 1.0 x 2.30

### **Advertisement Information:**

| Description | Start      | Stop       | Ins. | Cost/Day | Total |
|-------------|------------|------------|------|----------|-------|
| The Journal | 01/17/2018 | 01/17/2018 | 1    | 34.56    | 34.56 |

**Payment Information:** 

Date:

Order#

Type

01/16/2018

23898

**BILLED ACCOUNT** 

Total Amount: 34.56 Amount Due: 34.56

Comments: OCONEE COUNTY COUNCIL - NOTICE OF PUBLIC HEARING - ORDINANCE 2017-33

Attention: Please return the top portion of this invoice with your payment including account and ad number.

### Ad Copy

NOTICE OF PUBLIC HEARING
There will be a public hearing on
Tuesday, February 6, 2018 at 6pm in
Oconee County Council Chambers
located at 415 South Pine Street,
Walhalla, SC 29691 for the following
ordinance:

STATE OF
SOUTH CAROLINA
OCONEE COUNTY
Ordinance 2017-33
AN ORDINANCE AMENDING
CHAPTER 38 OF THE OCONEE
COUNTY CODE OF ORDINANCES,
IN CERTAIN LIMITED REGARDS
AND PARTICULARS ONLY,
REGARDING THE LAKE OVERLAY
DISTRICT WITH PARTICULAR
REFERENCE BEING MADE TO
THE NATURAL VEGETATIVE
BUJFFER; AND OTHER MATTERS
RELATED THERETO.



04 LEXUS LS430 147k miles S12,500 Pete's Auto 402 S. Oak St. Seneca - 864-882-1487



06 Chevrolet Monte Carlo 35K miles, \$12,000 Pete's Auto 402 South Oak Street Seneca • 864-862-1467



09 Lincoln MKS 45K miles, \$14,500, Pete's Auto 402 S, Oak St. - Seneca Call 882-1467



13 Honds CRV EX 42k miles, \*Reduced ..\$15,500\* Pete's Auto 402 S. Oak Street Seneca \* 884-882-1467



2001 Honda Accord EX Auto, Reduced to \$2,985. Cesh! Blue Ridge Automotive 3804 Blue Ridge Blud. Walhelle, 864-638-2129



2003 Ford Taurus SE Auto, Air, 155K Miles, \$2,985 Blue Ridge Automotive 3504 Blue Ridge Blvd. Walhalla, 864-638-2129 CITONITY AS LESSUE AND KEN CROOKS AS LESSEF FOR CEN-TAIN REAL PROPERTY, INCLUD-ING ALL IMPROVEMENTS THERE ON, LOCATED AT 207 CROOKS ROAD, SENECA, SOUTH CAROLI-NA, AND OTHER MATTERS RELA-TED THERESO.

NOTICE OF PUBLIC HEARING There will be a public hearing on Tuesday, February 8, 2018 at 6pm in Ocones County Council Chembers located at 415 South Pino Street, Walhata, SC 29681 for the following ordinance: STATE OF

SOUTH CAHOLINA
OCONEE COUNTY
Ordinance 2017-33
AN ORDINANCE AMENDING
CHAPTER 38 OF THE GOONEE
COUNTY CODE OF ORDINANCES,
IN CERTAIN LIMITED REGARDS
AND PARTICULARS ONLY,
REGARDING THE LAKE OVERLAY
DISTRICT WITH FARTICULAR
REFERENCE BEING MADE TO
THE NATURAL VEGETATIVE
BUFFER: AND OTHER MATTERS
RELATED THERETO.

NOTICE OF SALE
COA MODIS-CP-37-00418
STATE OF SOUTH CAROLINA
IN THE COURT OF COMMON
PLEAS COUNTY OF COMMON
PLEAS COUNTY OF COUNEE
Plantation Federal Bank as successor in interest to First Severs Bank
Platofit, v. Paggy B. Gray, J. Charles
Gray and Walaiford Ridge Owners
Association, inc.; Defectionitis).
TO THE DEFENDANTS: Pursuant to
the terms of the Mastar's Supplomental Order of Foredesure and
Sale granted in the above critical
case, I will sell on the next sales day,
the same being Monday, February 5,
2018, during the usual hours of
public sale before the in tha Goonce
County Dourthouse, 205 West Man
Street, Walhalla, South Carolina
20091, to the highest bidder, for
cash, in two separate sales, the two
horse-described connectes.

below-described properties PROPERTY #1: Lot 27 Waterford Ridge, Schepa, SC 29672 All that pertain, piece, parcell or lot of land, abusto lying and being in the State of South Garolina, County of Oconee being shown and designated as Lot Number Twenty-Seven (27), on plat of record in the Office of the Register of Deeds for Occine County, South Carolina in Plat Book B129 at Pages 1-5. The metes, bounds, courses and distances as upon said plat are incorporated herein by reference thereto. Raterance being invited to said plat for a fuller more accurate description of the above described property. Property Address: Lot 27 Waterford Ridge, Senoca, SC 29072 Tex Map Number: 165-08-01-027. This being a portion of the same property conveyed to Charles Bray by doed of Crescent Communities S.C., LLC. dated May 12, 2006 and recorded June 6, 2006 in Book 1566 at Page Sign the Office of the Register of Doods for Oconee County, South Carolina TERMS OF SALE: For Cash, The Clerk of Court will require a deposit of 5% of the bid amount in cash or certified funds, which is to be applied on the purchase price upon compliance with the bid, interest on the balance of the bid at 6.0% shall be paid to the day of compliance. In case of noncompliance within 20 days, after sale is final, the deposit of 5% is to be forfeited and applied to the Paintill's judgment dobt and the property re-advertised for sale upon the same terms at the risk of the former highest bidder. The sale shall BLUE RIDGE CARPET We Will Not Be Undersold

864.885.0667 1535 Blue Ridge Blvd, Serieca, SC

FIREPLACE

A Touch of Fire. Gas Logs & Fireplace Services



Fireplace Construction

Gas Lines & Logs Installation

Wood Stoves & Gas Appliances Installed

VETERAN'S DISCOUNT

"We Will Beat Any Competitors Price"

Insured & Certified

Call or Email Andrew a 864-888-7328 Elwood8323@AOL.com

HOME IMPROVEMENT

### BROWN'S HOME IMPROVEMENTS

Painting Interior & Exterior

Sheet Rock Repair, Pressure Washing & Roof Repairs Plumbing Repair Gutter Cleaning Do Odd Jobs Free Estimates



S85-1111 or 903-083:

Serving Oconce County Residents For Over 35

### **PUBLISHER'S AFFIDAVIT**

STATE OF SOUTH CAROLINA COUNTY OF OCONEE

OCONEE COUNTY COUNCIL

IN RE: OCONEE GOUNTY COUNCIL - NOTICE OF PUBLIC HEARING - ORDINANCE 2017-33

BEFORE ME the undersigned, a Notary Public for the State and County above named, This day personally came before me, Hal Welch, who being first duly sworn according to law, says that he is the General Manager of THE JOURNAL, a newspaper published Tuesday through Saturday in Seneca, SC and distributed in Oconee County, Pickens County and the Pendleton area of Anderson County and the notice (of which the annexed is a true copy) was inserted in said papers on 01/17/2018 and the rate charged therefore is not in excess of the regular rates charged private individuals for similar insertions.

Hal Welch General Manager

Subscribed and sworn to before me this 01/17/2018

Jenniser A. White Notary Public

State of South Carolina

My Commission Expires July 1, 2024

JENNIFER A WHITE NOTARY PUBLIC State of South Carolina My Commission Expires July 1, 2024

From:

Katie Smith

Sent:

Tuesday, January 30, 2018 2:40 PM

To:

ncannada@upstatetoday.com; dickmangrum@gacaradio.com; newstips@wyff4.com

Cc:

**Katie Smith** 

Subject:

**Legal Ad Request** 

Please run in the next edition of your publication. Please respond to the email to confirm receipt.

### "Notice of Public Hearing

There will be a public hearing on Tuesday, February 6, 2018 at 6pm in Oconee County Council Chambers located at 415 South Pine Street, Walhalla, SC 29691 for the following ordinance:

### STATE OF SOUTH CAROLINA OCONEE COUNTY

### Ordinance 2017-32

AN ORDINANCE AUTHORIZING THE EXECUTION AND DELIVERY OF A RESIDENTIAL LEASE AGREEMENT BETWEEN OCONEE COUNTY AS LESSOR AND KENT CROOKS AS LESSEE FOR CERTAIN REAL PROPERTY, INCLUDING ALL IMPROVEMENTS THEREON, LOCATED AT 207 CROOKS ROAD, SENECA, SOUTH CAROLINA; AND OTHER MATTERS RELATED THERETO."

### Please confirm receipt of this email by way of reply.

Best Regards, Katie

Katie D. Smith Clerk to Council

Oconee County 415 S. Pine St. Walhalla 864.718.1023 Fx. 864.718.1024 ksmith@oconeesc.com

CONFIDENTIALITY NOTICE: This e-mail message, including any attachments, is for the sole use of the intended recipient(s) and may contain confidential, proprietary, and/or privileged information protected by law. If you are not the intended recipient, you may not read, use, copy, or distribute this e-mail message or its attachments. If you believe you have received this e-mail message in error, please contact the sender by reply e-mail or telephone immediately and destroy all copies of the original message.

From:

Katie Smith

Sent:

Tuesday, January 30, 2018 2:41 PM

To:

ncannada@upstatetoday.com; newstips@wyff4.com; dickmangrum@gacaradio.com

Cc:

**Katie Smith** 

Subject:

**Legal Ad Request** 

Please run in the next edition of your publication. Please respond to the email to confirm receipt.

### "Notice of Public Hearing

There will be a public hearing on Tuesday, February 6, 2018 at 6pm in Oconee County Council Chambers located at 415 South Pine Street, Walhalla, SC 29691 for the following ordinance:

## STATE OF SOUTH CAROLINA OCONEE COUNTY Ordinance 2017-33

AN ORDINANCE AMENDING CHAPTER 38 OF THE OCONEE COUNTY CODE OF ORDINANCES, IN CERTAIN LIMITED REGARDS AND PARTICULARS ONLY, REGARDING THE LAKE OVERLAY DISTRICT WITH PARTICULAR REFERENCE BEING MADE TO THE NATURAL VEGETATIVE BUFFER; AND OTHER MATTERS RELATED THERETO."

### Please confirm receipt of this email by way of reply.

Best Regards, Katie

Katie D. Smith Clerk to Council Oconee County 415 S. Pine St. Walhalla 864.718.1023 Fx. 864.718.1024

ksmith@oconeesc.com

CONFIDENTIALITY NOTICE: This e-mail message, including any attachments, is for the sole use of the intended recipient(s) and may contain confidential, proprietary, and/or privileged information protected by law. If you are not the intended recipient, you may not read, use, copy, or distribute this e-mail message or its attachments. If you believe you have received this e-mail message in error, please contact the sender by reply e-mail or telephone immediately and destroy all copies of the original message.

### Oconee County Council

Oconee County Administrative Offices 415 South Pine Street Walhalla, SC 29691

Phone: 864-718-1023 Fax: 864 718-1024

E-mail: ksmith@oconeesc.com

Edda Cammick District I

Wayne McCall District II

> Paul Cain District III

Julian Davis District IV

J. Glenn Hart District V





### .....LEGAL AD.....

### PLEASE ADVERTISE IN THE NEXT ISSUE OF YOUR NEWSPAPER

The Oconee County Council will meet in 2018 on the first and the third Tuesday of each month [excluding July & August which will meet only on the third Tuesday of the month; April will meet on the second and fourth Tuesday; AND an additional meeting will be held in September] at 6:00 p.m. in Council Chambers, Oconee County Administrative Offices, 415 South Pine Street, Walhalla, South Carolina unless otherwise advertised.

Oconee County Council will also hold a Planning Retreat in February 2018 [TBD] in Council Chambers to establish short and long term goals.

Additionally, Council will meet on January 8, 2019 at 6:00 p.m. in Council Chambers at which point they will establish their 2019 council and committee meeting schedules.

Additional Council meetings, workshops and/or committee meetings may be added throughout the year as needed.

Oconee County Council Committees will meet in 2018 on the following dates/times in Council Chambers, 415 South Pine Street, Walhalla, South Carolina unless otherwise advertised.

The Law Enforcement, Public Safety, Health & Welfare [LEPSHW] Committee AND the Transportation Committee at 5:30 p.m. on the following dates: January 9, April 17, July 10 and October 9, 2018. Additionally, the LEPSHW will meet on January 23, 2018 at 5:00 p.m.

The Real Estate, Facilities & Land Management Committee AND the Budget, Finance & Administration Committee at 5:30 p.m. on the following dates: February 13, May 8, August 14 and November 13, 2018.

The Planning & Economic Development Committee at 5:00 p.m. prior to the Council meeting on the following dates: March 6, June 5, September 4 and December 4, 2018.



### February 6, 2018

### Public Comment SIGN IN SHEET 6:00 PM

The Public Comment Sessions at this meeting is limited to a total of 40 minutes, 4 minutes per person. Please be advised that citizens not utilizing their full four [4] minutes may not "donate" their remaining time to another speaker.

### PLEASE PRINT

|    | FULL NAME     | PURPOSE OF COMMENT |
|----|---------------|--------------------|
| 1  | Jean Jennings |                    |
| 2  | 0 0           |                    |
| 3  |               |                    |
| 4  |               |                    |
| 5  |               |                    |
| 6  |               |                    |
| 7  |               |                    |
| 8  |               |                    |
| 9  |               |                    |
| 10 |               |                    |
| 11 |               |                    |
| 12 |               |                    |
| 13 |               |                    |
| 14 |               |                    |
| 15 |               |                    |
| 16 |               |                    |
| 17 |               |                    |
| 18 |               |                    |
| 19 |               |                    |
| 20 |               |                    |
| 21 |               |                    |
| 22 |               |                    |
| 23 |               |                    |
| 24 |               |                    |
| 25 |               |                    |

Everyone speaking before Council will be required to do so in a civil manner. Council will not tolerate personal attacks on individual council members, county staff or any person or group. Racial slurs will not be permitted. Council's number one priority is to conduct business for the citizens of this county. All citizens who wish to address Council and all Boards and Commission appointed by Council should do so in an appropriate manner.



### PUBLIC HEARING SIGN IN SHEET

OCONEE COUNTY COUNCIL MEETING DATE: February 6, 2018 6:00 p.m.

Ordinance 2017-32 "AN ORDINANCE AUTHORIZING THE EXECUTION AND DELIVERY OF A RESIDENTIAL LEASE AGREEMENT BETWEEN OCONEE COUNTY AS LESSOR AND KENT CROOKS AS LESSEE FOR CERTAIN REAL PROPERTY, INCLUDING ALL IMPROVEMENTS THEREON, LOCATED AT 207 CROOKS ROAD, SENECA, SOUTH CAROLINA; AND OTHER MATTERS RELATED THERETO."

Written comments may be submitted at any time prior to the hearing for inclusion in the official record of the meeting.

Everyone speaking before Council will be required to do so in a civil manner.


Council will not tolerate personal attacks on individual council members, county staff or any person or group. Recial stars will not be permitted. Council's number one priority is to conduct business for the citizens of this county. All citizens who wish to address Council and all Boards and Commission appointed by Council should do so in an appropriate manner.

Public comment during a public hearing is not limited to four minutes per person.

Sign up sheets will be available thirty minutes prior to the hearing for those interested in addressing Council.

Written comments may be submitted at any time prior to the hearing for inclusion in the official record of the meeting. Please submit written comments to the Clerk to Council, 415 South Pine Street, Walhalla, South Carolina, 29691.

### Please PRINT your name





### PUBLIC HEARING SIGN IN SHEET

OCONEE COUNTY COUNCIL MEETING DATE: February 6, 2018 6:00 p.m.

Ordinance 2017-33 "AN ORDINANCE AMENDING CHAPTER 38 OF THE OCONEE COUNTY CODE OF ORDINANCES, IN CERTAIN LIMITED REGARDS AND PARTICULARS ONLY, REGARDING THE LAKE OVERLAY DISTRICT WITH PARTICULAR REFERENCE BEING MADE TO THE NATURAL VEGETATIVE BUFFER; AND OTHER MATTERS RELATED THERETO."

Written comments may be submitted at any time prior to the bearing for inclusion in the official record of the meeting.

Everyone speaking before Council will be required to do so in a civil manner.

Council will not tolerate personal attacks on individual council members, county staff or any person or group. Racial slurs will not be permitted. Council's number one priority is to conduct business for the citizens of this county. All citizens who wish to address Council and all Boards and Commission appointed by Council should do so in an appropriate manner.


Public comment during a public hearing is not limited to four minutes per person.

Sign up sheets will be available thirty minutes prior to the hearing for those interested in addressing Council.

Written comments may be submitted at any time prior to the hearing for inclusion in the official record of the meeting.

Please submit written comments to the Clerk to Council, 415 South Pine Street, Walhalla, South Carolina, 29591.

### Please PRINT your name



# APPALACHIAN COG TRANSPORTATION IMPROVEMENT PROGRAM - FY 2017-2022 FINANCIAL STATEMENT GUIDESHARE PROJECTS

| Diloge   | COUNTY             | BANK            | PROCRAM                   | PROGRAM                            | PROGRAM                     | FY 2037<br>FLAMMED | PLASINGS    | FY 2019<br>PLASNED | FV 2000       | PLANNED      | PLANNED<br>PLANNED                      | \$202-3023<br>(2517-3023) | COST (25 |
|--|--------------------|-----------------|---------------------------|------------------------------------|-----------------------------|--------------------|-------------|--------------------|---------------|--------------|---|---------------------------|----------|
| 5-61 (0) 0 FOST ADJ INSTRUCCTION INVESTMENTS<br>OF OF THE TO SECTO.  | CHENOKEE           | 2015-4          | SYSTEM UPDRAUE            | MINALACHIAN                        | 65815                       |                    |             | \$ 600 RM          | RCC 600'2 \$  |              |   | \$ 2,000                  |          |
| SC 133 MITERITORIAN AND MALBOAD BADGE<br>GMB SECTION INPROVINCIAL DATEOUR<br>ACCESSORIES REPLACEMENT   | PICKERS            |                 | SYSTEM UPGRADE<br>- FURAL | ирэмгисиним                        | 51608                       | \$ 4,300 cost      |             |                    |               |              |   | \$ 4,300                  |          |
| US 123 (CLEMSON BLVD), @ 5-419 (DAMS CHERK RD)   | DCOME              | 2016-1          | SYSTEM UPGRADE<br>- RUBAL | APPAINDHAN                         | STBSP                       | \$ 300 PT          | \$ 250 PW   | \$ 1,000 CON       |               |              |   | \$ 1,550                  |          |
| Lis zo de 5 tals Higher AM ED/S-133 plato  | Амреноом           | 2016-2          | SYSTEM UPGRADE.           | arbanachiats                       | S185P                       | 3d 0011 S          |             | S 350 kW           | \$ 1,500 0004 |              |   | \$ 2,150                  |          |
| US 176 (MARK ST) @ SC 187 (DONOT STANDLLY<br>SPRINGS FD)   | SPARTANBURG        | 2016-3          | SYSTEM OPERADE<br>RURAL   | Артодасним                         | 575.69                      | 36 1511 81         |             | 8 400 00N          |               |              |   | 5 220                     |          |
|  | SPARTANBURG        | 2038-4          | SYSTEM UPDIADE            | межении                            | 31559                       | 31 1007 5          |             | S NO RW            | S 500 CON     |              |   | \$ 1,100                  |          |
| US 76 (OLDSON HWY) & SAS (WISHNERD)  | ANDERSON           | 2016-5          | SYSTEM UPGRADE<br>- RURAL | MHCApeas                           | 95872                       | 34 000 5           |             |                    | S 450 RW      | \$ 1,800 COV |   | 5 3,450                   |          |
| SC 14 (ARST DAK HAY) @ 50 162 (DAGWAY RD) (S. 1 152 (DAGWAY RD) (S. 1 154 (DAGWAY RD) (S. 1 155 (DAGWAY RD) (S | 394070             | 2016.6          | SYSTEM UPGRADE            | APTALADHAN                         | STBGF                       |                    | \$ 500 PE   |                    | S 350 HW      | \$ 1,000 con |   | 5 2,450                   |          |
|  | PICKERS            | 20102           | SYSTEM UPGRADE.           | APPAIACHAR                         | 95815                       |                    | \$ 1,000 15 |                    |               | \$ 7,000 nw  | \$ 2,500 00%                            | N S 5,500                 |          |
| 85.99 St. 182/st.201   | 331000             | 5016-8          | SYSTEM UPDRABLE           | айнадасный                         | 45ET2                       |                    |             | 5 1,000 PE         |               | \$ 1,000 FIN | \$ 2,500 CON                            | N S 4,500                 |          |
| SCITUD STEVENS RD) 48 5 37 (W CHERRY RD)<br>SCICUD STEVENS RD) 48 5 65 IMMITTAL OFFICIALS  | OCCURE             | 2036-0          | SYSTEM UPGRADE            | АРРАЦИСНИМ                         | 40215                       |                    |             | S 500 PF           |               |              | W 985 8                                 | 2 750                     | w        |
| SC 150 (% LIMESTONE ST) 40 S J.H. (W CYNEM, ST)<br>SC 150 (% ACOLET HWYLE) % J.H. (E CHEM. ST)   | CHENCKEE           | 2016-103        | SYSTEM UPGRADS<br>- RURAL | ирыпусния.                         | 2000                        |                    |             |                    | \$ 500 Pt     |              | \$ 250 RW                               | 052 S A                   | 5 0      |
| SC 18 (ABREVILE HWY) @ SC US (DUT WEST HWY)  | 4ADERSON           | 2016-111        | SPSTEM UPGRADE<br>- RURAL | ADMINISTRAM                        | 1183#                       |                    |             |                    | 5 400 PE      |              |   | \$ 400                    | 0        |
| S-97 (DACRMAPLE ND) @ L-SAB (SCIDTTS BRIDGE HD)  | MOSESCH            | 2016-12         | SYSTEM UPGRADE<br>- ROTAL | APPRIADHIAN                        | 45012                       |                    |             |                    |               | \$ 500 75    |   | 9 500                     | 9        |
| HISTORY COURTY UNE TO 5.29 (HARBS BRIDGE RD) SACTY SECTION/MAINTENANCE RESUREACTIVE SACTY SECTION/MAINTENANCE SACTY SECTIO | ANDERSON           | 2016.2          | SYSTEM UPGRADE<br>RUFAL   | APPAIADHAN                         | STBGP                       | \$ 300 PE          | 5 6,000 CON |                    |               |              |   | DOLL 2                    | 0        |
| US 178<br>CONTS BOUNDARY TO ANDERSON COUNTY LINE<br>SAFETY SCHOOL MANUFARM COUNTY LINE<br>SAFETY SCHOOL MANUFARM COUNTY LINE   | PICKENS            | 2,986.5         | SYSTEM UPGRADE            | APPALACITAN                        | 31307                       |                    |             | \$ 100             | 1 1000        |              |   | 40                        | 0        |
| ACTION TO THE TAXABLE WAS SEVERAL REPORTED FOR A MADE OF A MADE AND A MADE OF TAXABLE AN | O THESE WAY READER | F.Wer ZUITSTICH |                           | 459000                             | CARRIEDAN CARRIDAN          | 5 12,003           | 1 5 10.838  | 5 5 7,975          | 6878 5 5      | 5 5,818      | 5 4512                                  | 2 5 12.068                | 0 00     |
| CIDS CONSUMPLIED, AN ADMINISTRATION, CA. DATHAL, FC. TRANSIT NADULIY CONSTRUCTION,   | A, PC: MANSH HADUF | r Construction, | 2012                      | PROPOSED ADVA                      | PROTOSED ADVANCEMENT ISCDOT |                    | -           | 11.5               | 1032011       | 11 7650      | 1 0                                     | \$ (11,78)                |          |
| VALTHAMET VEHICLE ACCUMENTS IN MAKEST PURCHEZ OF SERVED, OF DEFENDENCE.  DECTRETE, FLE FLANKWEITERSSHIP  | ACC SERVICE OF UP  | odius)          |                           |                                    | PAYBACK (SCOOT)             |                    |             |                    |               |              | -                                       | in                        |          |
|  |                    | 5               | o                         | GUIDESHARE AVARAGUE FOR PROJECTS 5 | due non mosect              | 5 15,348           | 8 \$ 15,725 | _                  | 9 5 14,518    | 1 5 11,612   | 111111111111111111111111111111111111111 | 1                         | -        |

SCOOL DANIELS ARE HERDERFED IN YOUR WANTED

\*GLIDISHARE ALLDCATION UPDATED FOR SMAANS DAW INCH 2015 PRESENTED DESTITATION AND USES OF BOURTED

15,50001 5 111701

18,7001

14,150) S 8,699 S

7,375 0 5

\$ (5,150) \$

GUDESHARE ALDCATED TO PLOJECT S